

Santa Clara Valley Water District Board Policy and Planning Committee Meeting

Teleconference Zoom Meeting

REGULAR MEETING AGENDA

Monday, January 25, 2021 2:00 PM

District Mission: Provide Silicon Valley safe, clean water for a healthy life, environment and economy.

BOARD POLICY AND PLANNING COMMITTEE

Nai Hsueh - District 5, Committee Chair Barbara Keegan - District 2, Committee Vice Chair Linda J. LeZotte, District 4 During the COVID-19 restrictions, all public records relating to an open session item on this agenda, which are not exempt from disclosure pursuant to the California Public Records Act, that are distributed to a majority of the legislative body, will be available to the public through the legislative body agenda web page at the same time that the public records are distributed or made available to the legislative body, or through a link in the Zoom Chat Section during the respective meeting. Santa Clara Valley Water District will make reasonable efforts to accommodate persons with disabilities wishing to participate in the legislative body's meeting. Please advise the Clerk of the Board Office of any special needs by calling (408) 265-2600.

COMMITTEE CLERK

Michele L. King, CMC Clerk, Board of Directors

Note: The finalized Board Agenda, exception items and supplemental items will be posted prior to the meeting in accordance with the Brown Act.

Santa Clara Valley Water District Board Policy and Planning Committee

REGULAR MEETING AGENDA

Monday, January 25, 2021

2:00 PM

Teleconference Zoom Meeting

IMPORTANT NOTICES

This meeting is being held in accordance with the Brown Act as currently in effect under the State Emergency Services Act, the Governor's Emergency Declaration related to COVID-19, and the Governor's Executive Order N-29-20 issued on March 17, 2020 that allows attendance by members of the Committee, staff, and the public to participate and conduct the meeting by teleconference, videoconference, or both.

Members of the public wishing to address the Committee during a video conferenced meeting on an item not listed on the agenda, or any item listed on the agenda, should use the "Raise Hand" or "Chat" tools located in Zoom meeting link listed on the agenda. Speakers will be acknowledged by the Committee Chair in the order requests are received and granted speaking access to address the Committee.

Santa Clara Valley Water District (Valley Water) in complying with the Americans with Disabilities Act (ADA), requests individuals who require special accommodations to access and/or participate in Valley Water Committee meetings to please contact the Clerk of the Board's office at (408) 630-2711, at least 3 business days before the scheduled meeting to ensure that Valley Water may assist you.

This agenda has been prepared as required by the applicable laws of the State of California, including but not limited to, Government Code Sections 54950 et. seq. and has not been prepared with a view to informing an investment decision in any of Valley Water's bonds, notes or other obligations. Any projections, plans or other forward-looking statements included in the information in this agenda are subject to a variety of uncertainties that could cause any actual plans or results to differ materially from any such The information herein is not intended to be used by investors or potential investors in considering the purchase or sale of Valley Water's bonds, notes or other obligations and investors and potential investors should rely only on information filed by Valley Water on the Municipal Securities Rulemaking Board's Electronic Municipal Market Access System for municipal securities disclosures and Valley Water's Investor Relations website. maintained on the World Wide Web https://emma.msrb.org/ at https://www.valleywater.org/how-we-operate/financebudget/investor-relations, respectively.

Under the Brown Act, members of the public are not required to provide identifying information in order to attend public meetings. Through the link below, the Zoom webinar program requests entry of a name and email address, and Valley Water is unable to modify this requirement. Members of the public not wishing to provide such identifying information

are encouraged to enter "Anonymous" or some other reference under name and to enter a fictional email address (e.g., attendee@valleywater.org) in lieu of their actual address. Inputting such values will not impact your ability to access the meeting through Zoom.

Zoom Meeting https://valleywater.zoom.us/j/97064725908 Meeting ID: 970 6472 5908

One tap mobile +16699009128,,97064725908# US (San Jose)

<u>Dial by your location</u> +1 669 900 9128 US (San Jose) <u>Meeting ID: 970 6472 5908</u>

1. Roll Call.

2. TIME OPEN FOR PUBLIC COMMENT ON ANY ITEM NOT ON THE AGENDA.

Notice to the Public: Members of the public who wish to address the Committee on any item not listed on the agenda should access the "Raise Hand" or "Chat" tools located in Zoom meeting link listed on the agenda. Speakers will be acknowledged by the Committee Chair in order requests are received and granted speaking access to address the Committee. Speakers comments should be limited to three minutes or as set by the Chair. The law does not permit Committee action on, or extended discussion of, any item not on the agenda except under special circumstances. If Committee action is requested, the matter may be placed on a future agenda. All comments that require a response will be referred to staff for a reply in writing. The Committee may take action on any item of business appearing on the posted agenda.

3. APPROVAL OF MINUTES:

3.1. Approval of Minutes.

<u>21-0096</u>

Recommendation: Approve the January 7, 2021 Minutes.

Manager: Michele King, 408-630-2711.

Attachments: <u>Attachment 1: January 7, 2021 Minutes.</u>

4. INFORMATION AND ACTION ITEMS:

4.1. Trails Policy Criteria and Guidance: Public Outreach Update.

20-1182

Recommendation: A. Receive information regarding the stakeholder and

community outreach for Valley Water's Public Trails Policy:

Criteria and Guidance; and

B. Provide input on the Criteria and Guidance and confirm next

steps.

Manager: Lisa Bankosh, 408-630-2618

Attachments: Attachment 1: Public Trails on Valley Water Lands: Draft Policy Ci

4.2. Work Plan, Meeting Schedule and Accomplishments Report.

21-0082

Recommendation: A. Review 2021 Board Policy and Planning Committee's Work

Plan and Accomplishments Report and incorporate any

new tasks; and

B. Schedule Committee meetings as appropriate.

Manager: Michele King, 408-630-211

Attachments: Attachment 1: 2021 BPPC Work Plan & Accomplishments Report

5. CLERK REVIEW AND CLARIFICATION OF COMMITTEE REQUESTS.

This is an opportunity for the Clerk to review and obtain clarification on any formally moved, seconded, and approved requests and recommendations made by the Committee during the meeting.

ADJOURN:

6.1. Adjourn to Regular Meeting at 2:00 p.m., on Monday, February 22, 2021, to be called to order in compliance with the State Emergency Services Act, the Governor's Emergency Declaration related to COVID-19, and the Governor's Executive Order N-29-20.

Santa Clara Valley Water District



File No.: 21-0096 Agenda Date: 1/25/2021

Item No.: 3.1.

COMMITTEE AGENDA MEMORANDUM

Board Policy and Planning Committee

SUBJECT:

Approval of Minutes.

RECOMMENDATION:

Approve the January 7, 2021 Minutes.

SUMMARY:

A summary of Committee discussions, and details of all actions taken by the Committee, during all open and public Committee meetings, is transcribed and submitted for review and approval.

Upon Committee approval, minutes transcripts are finalized and entered into the District's historical records archives and serve as historical records of the Committee's meetings.

ATTACHMENTS:

Attachment 1: January 7, 2021 Minutes.

UNCLASSIFIED MANAGER:

Michele King, 408-630-2711.



BOARD POLICY AND PLANNING COMMITTEE MEETING

DRAFT MINUTES

THURSDAY, JANUARY 7, 2021 1:00 PM

(Paragraph numbers coincide with agenda item numbers)

1. CALL TO ORDER

1.1 ROLL CALL

A special meeting of the Santa Clara Valley Water District (Valley Water) Board Policy and Planning Committee (BPPC) was called to order at 1:00 p.m. on January 7, 2021, in the District Headquarters Building, Conference Room A-124, 5700 Almaden Expressway, San Jose, California.

Board Members in attendance in Conference Room A-124: Director Nai Hsueh-District 5:

Board members attending by videoconference: Director Barbara Keegan-District 2, and Director Linda J. LeZotte-District 4; constituting a quorum of the BPPC.

Staff members in attendance in Conference Room A-124: Michele King, Clerk of the Board.

Staff in attendance by videoconference: Aaron Baker, Rechelle Blank, John Bougeois, Chelsea Busick, Rick Callender, Theresa Chinte, Jerry De La Piedra, Andy Gschwind Rachael Gibson, Vincent Gin, Karen Koppett, Marta Lugo, Devin Mody, Linda Nguyen, Melanie Richardson, Eva Sans, Kirsten Struve, Jenny Ta, Sue Tippets, Damaris Villalobos, Tony Vye, Greg Williams, Jenny Wu, Bhayani Yerrapotu, and Tina Yoke.

Guests/Public in attendance by videoconference: Director Tony Estremera (District 6), and Director John Varela (District 1).

2. TIME OPEN FOR PUBLIC COMMENT ON ANY ITEM NOT AN AGENDA

Chair Director Hsueh declared time open for public comment on any item not on the agenda. There was no one present that wished to speak.

3. 3.1 APPROVAL OF MINUTES – November 23, 2020.

Attachment 1 Page 1 of 3

The BPPC considered the draft minutes from the November 23, 2020 meeting. Director LeZotte requested that the name "John Kerry" in Item 4.3, on page 3 be corrected. It was moved by Director Keegan, seconded by Director LeZotte, and unanimously carried by roll call vote to approve the amended minutes.

4. Information and Action Items

4.1 DISCUSS PROPOSED MODIFICATIONS TO BOARD GOVERNANCE ENDS POLICY GENERAL PRINCIPLES E-1 RELATIVE TO ENVIRONMENTAL JUSTICE LANGUAGE AND PERFORMANCE METRICS.

Ms. Linda Nguyen reviewed the information on this item as presented in the attached Committee Agenda Memo and PowerPoint presentation.

Committee discussion:

- Director LeZotte requested that staff confirm with the disability community that "disability status" is the appropriate language.
- Chair Hsueh stated that an additional explanation should be included when this
 item is presented to the full board that describes that a performance measure for
 this policy is not appropriate at the policy level due to the changing goals every
 year based on work being performed.
- Director Keegan confirmed her agreement with the language "equitable across all communities" in General Principle 1.6 and stated that there may need to be change in the organization business approach that encompasses this new language.
- Hsueh stated that the E-1 General Principle language should be incorporate into all Ends policies.

Action: Finalize and schedule for full Board consideration.

4.2 REVIEW AND DISUCSS BOARD GOVERNANCE ENDS POLICY 2 TO PROPERLY REFLECT BOARD'S VISION.

Mr. Vincent Gin and Ms. Kirsten Struve provided an update on the work being performed to update Board Governance Ends Policy 2 (E-2) and share a few staff-level concepts.

Committee discussion:

- Director Keegan stated that it's important to think about desired outcomes that align with identified Board and organization values.
- Chair Hsueh agreed with staff that the current water conservation strategy in the Water Supply Master Plan could be separated and a strategy for demand management/water conservation could be identify which could elevate and make it functionally equal with water supply.
- Chair Hsueh stated that it's important that the policy not be overly detailed and should be understandable to the public.
- Chair Hsueh/Director Keegan agreed that affordability of water and social justice concepts need to be incorporated into policy language.

Attachment 1 Page 2 of 3

- Director Keegan confirmed that water affordability options need to be better communicated to the public so there is a better understanding of associated costs.
- Director LeZotte commented that there is a need to emphasize our commitment to incorporating an environmental approach into our projects that will make the organization more holistic.

Action: Staff to continue working on draft policy language for presentation at the March BPPC meeting.

4.3 WORK PLAN, MEETING SCHEDULE AND ACCOMPLISHMENTS REPORT.

Ms. Michele King reviewed the work plan and meeting schedule. It was agreed that the item on E-4 will be presented as a standalone item, and that the new Climate Change Ends Policy E-5 will be presented together with the Climate Change Action Plan. Chair Hsueh requested that the committee accomplishment report for 2020 be presented to the Board with the next committee meeting summary.

5. CLERK REVIEW AND CLARIFICATION OF COMMITTEE REQUESTS.

Ms. King noted that the committee support for staff's recommended modifications to the General Principles in Ends Policy 1 (E-1) and requested that they be presented to the full board for consideration.

7. ADJOURNMENT

Chair Director Hsueh adjourned the meeting at approximately 2:00 p.m.

Michele L. King Clerk of the Board

Approved:

Santa Clara Valley Water District



File No.: 20-1182 **Agenda Date: 1/25/2021**

Item No.: 4.1.

COMMITTEE AGENDA MEMORANDUM

Board Policy and Planning Committee

SUBJECT:

Trails Policy Criteria and Guidance: Public Outreach Update.

RECOMMENDATION:

- Receive information regarding the stakeholder and community outreach for Valley Water's Public Trails Policy: Criteria and Guidance; and
- Provide input on the Criteria and Guidance and confirm next steps. B.

SUMMARY:

At the Committee's October 26, 2020 regular meeting, the Committee recommended that staff schedule a community meeting in the December timeframe to solicit input on Santa Clara Valley Water District's (Valley Water) Draft Public Trails Policy: Criteria and Guidance (Criteria and Guidance; Attachment 1). The Criteria and Guidance provide a clear and objective process for trail projects that support healthy communities, engage residents to promote water resources stewardship, and protect water resources and streamside ecosystems in Santa Clara County.

The Criteria are evaluative standards by which Valley Water staff and the Board of Directors may objectively determine whether trail projects proposed on Valley Water lands are compatible with its core functions of water supply, flood protection, and environmental stewardship. The criteria include Planning and Public Outreach, Flood Protection, Valley Water Operations, Habitat Protection, Trail Maintenance and Security, Water Quality, Channel Stability, and Regulatory Compliance. Guidance provide detailed information for public agencies who are seeking a Joint Use Agreement with Valley Water for a trails project to meet the Criteria. The Criteria are anticipated to be considered by the Valley Water Board of Directors as a resolution, and the Guidance as administrative policy.

The Criteria and Guidance interpret existing Board Governance Policy pertaining to trails, including the District Act, the Water Resources Stewardship Ends Policy E.4, and Resolutions establishing recreational, joint use of Valley Water facilities. The Criteria and Guidance reflect Valley Water's Water Resources Protection Ordinance, including the Guidelines and Standards for Land Use Near Streams, and clarify how the ordinance applies specifically to trails projects.

The Criteria and Guidance was developed with input from a Technical Advisory Committee (TAC) including representatives from the Santa Clara Valley Open Space Authority, the County of Santa Clara Department of Parks and Recreation, Midpeninsula Regional Open Space District, and the City of San Jose Department of Parks Recreation, and Neighborhood Services. The draft was then

File No.: 20-1182 **Agenda Date: 1/25/2021**

Item No.: 4.1.

provided to public works staff of every city of Santa Clara County for review and feedback, as well as to environmental stakeholders. All comments provided during this process were incorporated or otherwise directly responded to by staff.

A community meeting was held via Zoom on December 17, 2020. Approximately 90 members of the public attended the meeting. As a means of engaging the audience and demonstrating the complex factors Valley Water must consider for trail Joint Use Agreements, a series of survey questions were posed and responses were shown in real time during the presentation. Public comments and questions were then received. The majority of comments were in support of the Criteria and Guidance or were clarifying questions regarding the Habitat Protection criteria. Staff are currently considering modifications to this criteria to define a riparian setback requirement.

At this time, staff seek input from the Board Policy and Planning Committee on the Criteria and Guidance. Staff will incorporate the Committee's input, then present the revised Criteria and Guidance to the Environmental and Water Resources Committee and/or other committees as recommended by the BPPC. Following this, the Criteria and Guidance would be presented for consideration by the full Board.

ATTACHMENTS:

Attachment 1: Public Trails on Valley Water Lands: Draft Policy Criteria and Guidance

UNCLASSIFIED MANAGER:

Lisa Bankosh, 408-630-2618



Public Trails on Valley Water Lands: Draft Policy Criteria and Guidance

Trails on Valley Water Lands Policy Criteria and Guidance

Table of Contents

- 1.0 Introduction
- 2.0 Existing Valley Water Policy Related to Trails
- 3.0 Trail Policy Criteria
- 4.0 Guidance to Meet the Trail Policy Criteria

Figure 1 – Valley Water/Partner Agency Trail Joint Use Agreement Approval Process Flow Chart

Attachment 1 – Trail Project Screening Requirements

Attachment 2- Joint Use Agreement Application Requirements

Attachment 3 – Sample Biological Resources Assessment Requirements

Appendix A - Valley Water Policy Pertaining to Trails

1.0 Introduction

The Santa Clara Valley Water District (Valley Water) holds approximately one-third of Santa Clara County's creek miles, nine of its reservoirs, and narrow bands of adjacent lands totaling about 12,000 acres, in fee title ownership. Valley Water's enabling legislation and existing policies provide for the use of these lands for trails and other recreation that does not unduly impact operations, and is compatible with its water supply, flood protection and environmental stewardship functions.

As of 2020, over 40 miles of trails are in use on Valley Water land. These trails are operated and maintained by any city, special district or the County of Santa Clara, which has jurisdictional authority and financial capacity to do so, through entering into a Joint Use Agreement with Valley Water. Valley Water does not plan, construct, operate, or maintain trails.

In December 2018, members of Valley Water's Community Projects Review Unit, together with staff environmental planners, biologists, and operations and maintenance supervisors, convened a task force to develop criteria and guidance for agencies proposing trails on Valley Water lands. The goal of this effort is to provide a clear Joint Use Agreement process for trail projects on Valley Water lands, including objective requirements that must be met to maintain Valley Water's operational and environmental stewardship functions.

The Trail Policy Criteria (Criteria) clarify that partner agencies are responsible for all aspects of trails from start to finish: from planning, public, stakeholder, and community outreach; through the design and environmental review process; and finally, operations, maintenance, and patrol of the trail. The Criteria also set objective requirements for trail projects to ensure that Valley Water's flood protection, water quality, channel stability, habitat protection, and operational needs are met.

These requirements are then explained in detail in the Guidance to Meet Trail Policy Criteria (Guidance), which compiles information from existing Valley Water administrative policy (such as Water Resources Protection Manual and the Guidelines and Standards for Land Use Near Streams); provides additional detailed requirements for biological resources protection and environmental review; and clarifies the steps in the Joint Use Agreement and Water Resources Protection Ordinance encroachment permit process.

Together, the Trail Policy Criteria and Guidance are intended to provide a roadmap for a collaborative process between Valley Water and agencies proposing a trail on Valley Water lands. This collaborative process begins with thorough planning and outreach led by the agency proposing the project, and continues in an iterative fashion through design and environmental review pursuant to CEQA, for which Valley Water acts as a Responsible Agency. The Criteria and Guidance will allow issues to be identified and addressed early, and/or incompatible projects be eliminated, during the project scoping

13

or very early planning phase. Valley Water hopes that this clear and objective process will result in trails that support healthy communities, engage residents to promote water resources stewardship, and protect water resources and streamside ecosystems in Santa Clara County.

The Trail Policy Criteria and Guidance shall also be used to guide development of trail projects which are seeking funding through Valley Water's Safe Clean Water and Natural Flood Protection Grants and Partnerships Program. More information about this program can be found at https://www.valleywater.org/grants

2.0 Existing Valley Water Policy Related to Trails

District Act

The Santa Clara Valley Water District was created by an act (Act) of the California Legislature, and operates as a state of California Special District, with jurisdiction throughout Santa Clara County. The Act has been amended several times since its initial passage. The complete updated text of the Act provides for the powers and purposes of Valley Water, including to enhance, protect, and restore streams, riparian corridors, and natural resources in connection with carrying out the purposes set forth in this section; and to preserve open space in Santa Clara County and support the county park system. Section 5, Chapter 14, grants Valley Water the power "To acquire, construct, maintain, operate, and install landscaping or recreational facilities in connection with any dam, reservoir, or other works owned or controlled by the district". This power is exercised according to Board Resolutions described below and included as Appendix A.

Board Resolution 72-44 Recreation Uses of Groundwater Recharge Facilities (1972) This resolution established policy that provides for public recreational use of groundwater recharge facilities and adjacent lands that is compatible with the recharge function of the facility, that said facilities shall be operated and maintained to permit such joint use whenever feasible; that the provision, maintenance, and use of shall be the responsibility of an appropriate public agency by contract, whenever feasible.

Board Resolution 74-38 Joint Public Use of District Facilities (1974)

This resolution states that it is in the public interest to secure diversified uses of District property to the greatest extent compatible with the primary purpose of such property; that such use shall not unduly interfere with the District's use; that the partner agency will assume full responsibility for maintenance and policing of the use and full responsibility for liability; will take full responsibility for the installation, maintenance and removal of improvements convenient for the joint use; and will solicit public comment and opinion of adjacent property owners and of the affected community.

<u>Board Resolution 82-30 Joint Use of Lands Acquired for Upper and Lower Llagas Creek</u> PL 566 Watershed Projects(1982)

On May 25, 1982, the Board adopted Resolution 82-30 (Appendix A), declaring a policy to govern joint use of lands acquired for Upper and Lower Llagas Creek PL-566 (PL-566) Watershed projects. The policy states that the District shall neither make nor permit any use whatever for public access for park, trails, or recreation or similar purposes of lands presently owned or acquired by it for the Upper and Lower Creek Watershed projects while adjacent lands are within the areas designated Resource Conservation Areas in the land use plan of the General Plan of the County of Santa Clara.

The County land use, "Resource Conservation Areas", is an umbrella designation that includes agricultural, open space, baylands, hillsides, park, and ranch lands. These land uses occur largely along Llagas Creek from the Pajaro River to Lake Silveira and its tributaries (reaches 1 through 4 of the PL-566 project) and do not include lands in the urban areas of Gilroy and Morgan Hill. As trail projects are proposed within PL-566 project area and planning and environmental review are completed by the local public agencies, waivers of Resolution 82-30 may be approved by Valley Water on a case-by case basis.

<u>Joint Resolution of the Board of Supervisors of the County of Santa Clara and the Board of Directors of the Santa Clara Valley Water District.</u>

In 2018, Valley Water and the County of Santa Clara adopted a resolution approving shared principles as a framework for the land use relationship between the parties. The Resolution emphasizes existing policy intersections between the two agencies, including those sections of the District Act (see above) which grant Valley Water the power to preserve open space and support the County Parks system, and to acquire, construct, maintain, operate, and install recreational facilities in connection with any dam, reservoir, or other works owned or controlled by Valley Water. The full text of the resolution is provided in Appendix A.

Board Governance Ends Policies

The Valley Water Board of Directors directs its appointed officers to accomplish a set of Ends related to Water Supply, Natural Flood Protection, and Water Resources Stewardship (which are being updated at the time of this writing). The Draft Ends Policy E-4, Water Resources Stewardship, includes the objective to provide appropriate public access to Valley Water's streamside and watershed lands, as part of the overall Goal 5: Engage the community to promote watershed stewardship. This Trail Policy Criteria and Guidance provide evaluative standards that define appropriate public access, and instructions for how proposed trail projects can meet the standards.

3.0 Trails Policy Criteria

Valley Water permits the use of its lands for appropriate public access trails (Trail Projects) that are constructed, operated, and maintained by other public agencies and jurisdictions (Partner Agencies) through Joint Use Agreements with Valley Water. The Trails Policy Criteria (Criteria) are evaluative standards that inform the Valley Water Board of Director's decision-making process for evaluating a Joint Use Agreement for a Trail Project. The Criteria ensure that Trail Projects support healthy communities, while maintaining operation of Valley Water facilities for water supply and flood control, sustaining water quality to meet regulatory standards, and meeting environmental objectives. There are eight Criteria, each corresponding to an area of particular concern for Valley Water. The Criteria are listed below, and are defined in the following Guidance section.

- Planning and Public Outreach. The Partner Agency with authority over the
 use, management, and policing of the Trail Project shall have completed a public
 planning and community outreach process prior to Valley Water's consideration
 of a Joint Use Agreement.
- 2. Flood Protection. Trail Projects, at a minimum, must not reduce existing or design levels of flood protection provided by a Valley Water facility both from operation and maintenance perspectives, adversely affect existing FEMA flood mapping, increase the extent of flooding or increase the frequency of flooding. Trail Projects must be compatible with planned Valley Water capital projects.
- Water Quality. Trail Projects will be designed to minimize erosion and the flow of pollutants, including trash and litter, into aquatic environments. Pervious trail surfaces are preferred.
- Channel Stability. Trail Projects, including any in-channel project components, must not adversely affect channel stability or cause or exacerbate existing erosion problems.
- **5. Habitat Protection.** Construction and use of Trail Projects must not result in serious or major disturbance to biological resources, including aquatic, riparian, and wetland habitat, and the streamside ecosystem.
- 6. **Maintenance and Security.** Maintenance, policing, and management of the Trail Project is at the sole cost and responsibility of the Partner Agency. Removal or alteration of trail infrastructure for any reason, shall be at the cost of the Partner Agency.
- 7. **Valley Water Access.** The Trail Project must not limit or constrain Valley Water access to maintain and operate its facilities.
- 8. **Regulatory Compliance.** The Partner Agency is responsible for completing environmental review pursuant to the California Environmental Quality Act and obtaining all necessary regulatory permits prior to trail construction and use.

16



4.0 Guidance to Meet the Trail Policy Criteria

The following Guidance is intended to aid Partner Agencies in planning, siting, and designing a trail that will meet the Criteria. The Guidance, in part, compiles relevant sections of Valley Water's Water Resources Protection Ordinance (https://www.valleywater.org/contractors/doing-businesses-with-the-district/permits-working-valley-water-land-or-easement/water-resources-protection-manual), and provides additional process requirements for Joint Use Agreements (JUAs) for Trails Projects. While flexible, the Guidance is written to minimize subjectivity and therefore aids both the Partner Agency and Valley Water staff in developing the JUA.

Process

The typical JUA process for a Trail Project is shown in **Figure 1.** Valley Water offers a two-step process for reviewing Trail Projects. The first step provides a Partner Agency with the opportunity to screen potential Trail Projects prior to investing significant resources to conduct the studies required to submit JUA and encroachment permit applications. Trail Project Screening is appropriate for the review of long-range trail planning projects that may include trail feasibility studies and master plans and/or incorporation of trails in general plans and specific plans.

Step 1 – Trail Project Screening

The Partner Agency shall submit conceptual designs and information describing how the Trail Project meets the requirements for review by Valley Water staff (Attachment 1 – Trail Project Screening Requirements). If the materials are complete Valley Water's Community Project Review Unit will conduct a site visit with Partner Agency staff to fully understand the proposed Trail Project and identify issues to be addressed in future studies. The screening process/site visit will culminate in response letter to the Partner Agency. This letter will provide an assessment of the feasibility to develop the Trail Project as proposed on Valley Water lands, and/or recommend alternative alignments or design features to improve feasibility (if possible). The Trail Project screening phase may therefore be an iterative process.

Step 2 – Joint Use Agreement Application

The Partner Agency formally initiates the JUA Application process by submitting the materials identified in Attachment 2 – Joint Use Agreement Application Requirements. Following JUA application submittal, Valley Water's Community Projects Review Unit will review the application materials. If the application is incomplete or includes non-conforming items, the Partner Agency will be informed and requested to address and resubmit these items, if feasible.

4.1 Public Outreach by the Partner Agency

The Partner Agency shall conduct a thorough public process for the Trail Project which includes meaningful opportunities for public and stakeholder input at phases of trail planning. Trail Projects which are included in regional, general, or countywide master

Trail Project Joint Use Agreement and Permit Process



VW staff provides feedback on plans, addresses Partner Agency comments on JUA, prepares Responsible Agency CEQA documentation Partner Agency governing body approves JUA VW Board approves JUA Partner Agency submits signed/stamped 100% plans to VW for VW Water Resources Protection Ordinance permit issuance VW issues Water Resources Protection Ordinance permit for trail construction

Clean Water • Healthy Environment • Flood Protection

18 Attachment 1 8 of 39

plans must also be subject to a specific planning process which includes public and stakeholder outreach. Stakeholders can include adjacent property owners, resource and regulatory agencies with jurisdiction over the Trail Project, in addition to trail user groups and non-governmental organizations. Outreach for the Trail Project shall be inclusive, with equitable opportunities for all members of the community to participate. Valley Water is committed to providing equal access to its lands regardless of racial or economic characteristics of the trail user community. When necessary, targeted outreach shall be conducted to neighboring landowners.

Valley Water supports the Partner Agency's planning and public outreach process through review of preliminary design products and attending and/or participating in public and stakeholder meetings. To facilitate this, the Partner Agency shall inform Valley Water of any public meetings a minimum of five (5) business days in advance of the public meeting. Materials, displays, and presentations included in the meeting shall be provided for review at that time.

Documentation of the public outreach process shall be provided by the Partner Agency when submitting a Trail Project for consideration by Community Projects Review Unit. Documentation shall include a record of public, community, stakeholder, and other meetings, as well as written or online outreach efforts.

4.2 Flood Protection

Trail Projects must not reduce the size of the active channel and floodplain conveyance area or re-direct channel flow to the detriment of channel stability. If trail development is proposed within the channel or active floodplain, a hydraulic analysis must be conducted to confirm that no increase in erosive velocity or flood elevations will result. The hydraulic analysis shall be prepared using HEC-RAS modeling format and include a scour analysis of the channel and active floodplain. Smaller streams in upper watershed areas may be exempt from this requirement. A geomorphic assessment may also be required if there is a possibility the project may increase channel instability. Additionally, in some cases sediment transport modeling may be necessary to determine if the project will alter routine sediment removal needs. Definitions and additional detail may be found in the Water Resources Protection Manual (https://www.valleywater.org/contractors/doing-businesses-with-the-district/permits-working-valley-water-land-or-easement/water-resources-protection-manual).

Creek Crossings

In general, pedestrian/bicycle bridges must be located a minimum of two feet above the 100-year flood elevation, or two feet above the Flood Hazard Flood Insurance Rate Map flood elevation (located at https://msc.fema.gov/portal/home) and be constructed as clear span structures. If the length of the span makes clear span infeasible, the following requirements apply:

 Footings and pile caps are designed based on channel scour to prevent erosion;



- Foundation depth is a minimum of three (3) feet below the active channel invert; and
- Piers or pier walls are located outside the low flow channel and do not impair access to the channel for maintenance.

Clearance under pedestrian/bicycle bridges must be a minimum of 14 feet from the bridge soffit to the channel invert in settings where equipment must have access to the creek bed. Valley Water staff will determine if and where creek bed access is required for operations and maintenance. Culvert crossings are strongly discouraged. In cases where a bridge is infeasible, culvert design must include consultation with the Regional Water Quality Control Board, and must not impede flows.

Boardwalks

Boardwalks must not overhang or encroach beyond or within the top of bank (otherwise requirements for bridges shall apply).

Vegetation Planting/Landscaping

Revegetation or landscaping associated with the Trail Project shall consist of appropriate native plants that do not impact flow conveyance of, or maintenance access to, the channel. Additionally, plantings must not reduce or limit Valley Water's ability to provide future mitigation for its own purposes on Valley Water lands (also see **Habitat Protection**). Planting plans identifying location, number, and species shall be included in design plans for review during the JUA process.

4.3 Water Quality

The Trail Project shall include stormwater runoff reduction measures to prevent the flow of pollutants including sediment, litter, pet waste, pesticides, and chemical spills, into the creek or waterbody. Sheet flows along the trail surface toward the creek and associated concentration of flows over the creek bank shall be avoided through design, including proper slopes, angles, and surface materials. The use of pervious pavement is encouraged. Pervious pavement is a load-bearing, durable surface constructed over a subbase/base structure typically consisting of compacted, open-graded aggregate. This layer or layers temporarily stores water prior to infiltration or drainage to a controlled outlet. Pervious pavement must be cleaned regularly to maintain its infiltration capacity (see **Maintenance**). Pervious pavement shall not be utilized for Trail Projects located on levees or some other engineered banks.

Stormwater treatment shall be incorporated into the Trail Project according to the applicable Municipal Regional Permit Provision C.3. If required by this provision, treatment methods include bioretention areas, infiltration trenches, extended detention basins, vegetated swales, or, at a minimum, vegetated buffer strips. Piped subsurface drainage, drain dips, or swales must discharge to a lower elevation bioswale or appropriate C.3 feature, or an existing/new outfall. And, in combination with other runoff reduction measures, pervious pavement may be used to meet Provision C.3

Best Management Practices and other measures to reduce trail impacts to water quality, which may include providing and maintaining trash receptacles, installing signage to reduce litter and pet waste, to reduce pollution shall be included in construction plans and/or specifications for the Trail Project. If the Trail Project will result in one acre or more of soil disturbance, a Construction General Permit through the San Francisco Bay Regional Water Quality Control Board may be required. For smaller projects, pollution prevention BMPs are available here: https://scvurppp.org/pdfs/1415/SCVURPPP_Countywide_Program_BMP_Plan_Sheet_041615.pdf

4.4 Channel Stability

Chapter 1 of Valley Water's Water Resources Protection Manual, available at https://www.valleywater.org/sites/default/files/WRPM%20Ch%201.pdf, provides detailing information regarding channel stability requirements. General guidelines to aid Partner Agencies in designing Trail Projects that avoid impacts to channel stability are provided below.

Trails and engineered trail structures must not adversely affect channel stability due to erosive streamflow or runoff or sediment aggradation (also see **Water Quality**). Trail Projects must submit a hydraulic analysis using HEC-RAS modeling format (see Flood Protection).

Trail Projects must avoid exacerbating existing erosion problems. Alternately, Trail Projects may repair the existing problems or provide funding for Valley Water long-term maintenance actions. Valley Water is under no obligation to repair streambank erosion or make other repairs solely to maintain trail function or use; however, repair of streambank erosion unrelated to trails is within Valley Water's general responsibility. If a Partner Agency wishes to repair streambank erosion or other repairs solely to maintain trail function or use, Valley Water will coordinate with Partner Agency and will not unreasonably deny request. If streambank repair is deemed beneficial to both Valley Water and Partner Agency, both parties may join in partnership to complete the necessary repairs.

If trails are proposed along natural channels with unstable banks or recurring erosion damage, the trail project shall include appropriate bank stabilization measures such as earth repair with compacted soil, buried rock buttress, live construction, contour wattling or planting, or other bioengineering techniques. Design of the bank stabilization measures shall occur in close coordination with Valley Water staff, maintain or improve conveyance capacity of the channel, and shall not increase long-term maintenance needs for the project reach. Detailed design guidance is available in the Water Resources Protection Manual (https://www.valleywater-land-or-easement/water-resources-protection-manual).



As an alternative to including bank stabilization measures in the project, the applicant may choose to enter into a long-term maintenance agreement with Valley Water as part of the terms of the JUA. The long-term maintenance agreement would include funding by the Partner Agency to ensure that other required maintenance activities are not affected by the additional, trail-related maintenance.

4.5 Habitat Protection

Riparian habitats are found along the stream courses in Santa Clara County. These creekside plant communities provide refuge and forage for many animals and support threatened and endangered species. Throughout the San Francisco Bay Area, riparian habitat has been lost and degraded for a variety of reasons including urbanization of watersheds, channelization of streams and introduction of exotic species. Climate change may further degrade the riparian habitats. More than 225 species of birds, mammals, reptiles, and amphibians depend on California's riparian habitats.

Construction and use of Trail Projects must minimize or avoid disturbance to biological resources, including riparian habitat. Potential direct and indirect impacts to biological resources from the construction and use of the proposed Trail Project must be carefully analyzed by a qualified biologist and included with the Joint Use Agreement Application (Attachment 2 – Joint Use Agreement Application Requirements and Attachment 3 - Sample Biological Resources Assessment Table of Contents). The Biological Resources Assessment shall, at a minimum, clearly identify the natural vegetation communities, special-status species, wildlife corridors, sensitive or anticipated jurisdictional lands (such as wetlands and riparian habitat), existing Valley Water Mitigation Areas, and Santa Clara Valley Habitat Plan Land Cover Types, if applicable, potentially impacted by the Trail Project. The assessment shall identify potential impacts from construction and use of the Trail Project on these resources and recommend appropriate measures to avoid or minimize potential impacts.

The Biological Resources Assessment will form the basis for Valley Water's analysis of the feasibility of the proposed Trail Project related to the Habitat Protection criteria, and will presumably also form the basis for the Trail Partner's environmental review pursuant to CEQA and subsequent regulatory permitting. However, it should be noted that Valley Water's requirements for Habitat Protection are not intended to be precisely aligned with established thresholds which determine the level of significance of, and required mitigation for, impacts to Biological Resources under CEQA or other state and federal regulations. Valley Water will determine whether the proposed Trail Project meets the Habitat Protection criteria on a case-by-case basis according to, but not limited to, the guidelines detailed below. The **Regulatory Compliance** section provides information about Valley Water's role as CEQA Responsible Agency.

The guidelines below are intended to assist Partner Agencies to design Trail Projects that meet Valley Water's Habitat Protection criteria.

Sensitive Trail Siting and Design.

New construction of trails or trail segments within wetlands or parallel to waterways within contiguous riparian habitat shall be avoided, and an appropriate buffer provided where feasible. Access areas to the waterway or riparian habitat for interpretive/educational purposes, aligned and designed to minimize impacts to habitat, are encouraged. Trail Projects shall be located along existing access roads or within other previously-disturbed areas, and shall be generally limited to one side of the waterway. Crossings shall be avoided to the maximum extent feasible to minimize shading impacts on the streams. Bridges proposed as part of a Trail Project should typically be situated perpendicular to streamflow.

Protection of Native Vegetation.

Trail Projects shall avoid removal or substantial pruning of native trees, and seek an alignment that maintains a contiguous tree canopy. If tree removal is required, the trail shall be aligned such that young/small, unhealthy, non-native, or trees unlikely to reach maturity due to site conditions (e.g., located beneath power lines, growing in confined areas, shaded out by larger trees, etc.), are targeted for removal.

Protective Design Features.

Measures to minimize habitat degradation from trail use include: the use of natural barriers or other design elements such as signage, short fencing, native plantings and bollards to discourage off-trail use, designated access points or viewing areas designed to focus access in less sensitive areas, abandoning and restoring unauthorized access areas, installing interpretive and regulatory signage, and regular patrol.

Minimize Grading and Excavation

Grading and excavation for the trail project shall be minimized, with unpaved trails designed to follow natural land contours to the extent feasible and avoid disruption of natural drainage patterns (avoiding concentration of runoff over the creek bank). Paved trails should be graded to drain away from the creek to avoid erosion and rills on the creek bank which commonly occur when the top of bank is paved. Excavation for trail projects must avoid disturbing the root systems of mature native trees. This is generally defined by the dripline, or outer circumference of the canopy. If grading or excavation must occur beneath the dripline of native trees, a certified arborist must be consulted to determine appropriate tree protection measures or alternate setbacks. Additional BMPs may be required when working adjacent to the channel to ensure water quality is not impacted due to excavation and grading.

Wildlife-Friendly Lighting

Except as required by law, or to provide for visitor safety at trail undercrossings or other engineered structures or other key locations, lighting is prohibited. If lighting is required, it shall be outside riparian habitat and of a wildlife-friendly design (shaded/shielded, directed down, motion-sensored, lighting color/wavelength, timers to control lighting use).

Native Planting

Revegetation or landscaping associated with the Trail Project shall consist of appropriate native plants that do not impact flow conveyance of, or maintenance access to, the channel. Additionally, plantings must not reduce or limit Valley Water's ability to provide future mitigation for its own purposes on Valley Water lands (also see **Habitat Protection**). Planting plans identifying location, number, and species shall be included in design plans for review during the JUA process.

Trail Undercrossings

New trail undercrossings of roads and highways, where maintenance roads do not exist, should be located above the 10-year flood return interval unless no other feasible alternative exists.

Habitat Enhancement

Habitat enhancement may be incorporated into the design of the Trail Projects to offset adverse effects and create an overall beneficial impact on habitat quality. Such enhancements may include geomorphological restoration (improving the channel bed and banks of the creek to restore historic channel or floodplain connectivity), removal of existing barriers to aquatic habitat connectivity, and relocating or reconstructing existing trails or other developed areas to correct environmental damage, restore natural drainage patterns, and/or improve stormwater infiltration and treatment.

4.6 Maintenance and Security

Trail maintenance plans are required as part of the Joint Use Agreement and shall include, at a minimum, the following items:

- a. Annual trail brushing (trimming vegetation back to maintain designed trail width and vertical clearance) and trail-associated invasive species control, and vacuuming of pervious pavement and other drainage system maintenance as applicable, as-needed hazardous tree removal, tread/trail surface repair, maintenance and monitoring of plantings, and trash and graffiti removal.
- b. A schedule of maintenance inspections.
- c. A detailed action plan and parties responsible for trail closure required for Valley Water maintenance actions and during winter storms resulting in high creek flows flooding trail underpasses. The trail closure plan must include bicyclist and pedestrian detour routes that can be utilized during closures. The Partner Agency shall be responsible for the implementation of the trail detour and shall be the primary contact for trail users during a Valley Water maintenance closure of the trail. Valley Water staff will provide contact information for questions relating to the project and timeline as needed and will work with the Partner Agency to provide project information to trail users. Signage shall be provided in advance of the trail closure, with users instructed to address questions or comments to the Partner Agency. Whenever possible, Valley Water will provide a minimum of one-week advanced notice of routine or planned maintenance.
- d. Trail security is the responsibility of the Partner Agency.

e. An annual budget for addressing routine, annual, adaptive management actions and unanticipated trail maintenance needs, with a funding source identified. It is recommended that the Partner Agency secure associated permits to undertake these activities while seeking construction permits.

Trail maintenance plans shall be reviewed and considered with the JUA application.

4.7 Valley Water Access

Trail Projects, including all above-grade engineered structures and signage, must be sited and designed to provide a clear path of travel for Valley Water maintenance, operations, and emergency vehicles. Trail closures during Valley Water maintenance activities are mandatory and the responsibility of the Partner Agency. Fencing or other safety and security features, if required to protect trail users, Valley Water assets or adjacent public or private property, must typically be located at or outside of the Valley Water property boundary unless otherwise acceptable to Valley Water and such features allow necessary access, maintenance and operations. See also *Stream Channels*, section e., on following page.

Valley Water lands are required to construct and maintain flood protection and water supply infrastructure. Therefore, Trail Projects on Valley Water lands have the potential to impact levees, concrete channels, engineered channels (non-concrete lined), natural channels, flood walls, and water utility facilities such as dams, reservoirs, water diversion infrastructure, pipelines and percolation ponds. Trail Projects must identify and avoid impacts to operation and maintenance of these facilities. Spatial location data for Valley Water facilities is available upon request (see **Screening Criteria**, below).

Information on typical maintenance activities and associated access requirements are provided below.

Stream channels. Channel maintenance activities generally include sediment removal, streambank protection/repair, clearing of trash and debris, vegetation management and invasive species control, and riparian planting. Required access standards for routine channel maintenance include:

- a. Maintenance roads must be maintained at their existing width, generally 18 feet, but no narrower than 12 feet. Partner Agency shall secure additional lands as feasible to maintain adequate path of travel for Valley Water maintenance vehicles.
- b. Landscaping or riparian habitat plantings associated with the Trail Project must not constrict the width of existing maintenance roads. Trimming or pruning of plantings may be required on a seasonal basis and is the responsibility of the Partner Agency (see **Maintenance**).
- c. Irrigation, if necessary, must be temporary and should typically be above ground, to be removed following the plant establishment period.

- d. Utilities necessary for the Trail Project shall not be located on Valley Water property except for necessary storm drainage features as described in Section 4.3 above.
- e. Fencing between the trail and the channel is not permitted, except in special circumstances of particular safety concern. Fencing shall be constructed to facilitate easy removal or minimization (fold-down railing) by the Partner Agency (such using removable bollards or posts). Such removal shall occur within 10 business days of receiving written request from Valley Water.
- f. All trail furniture, amenities, and signage must maintain a clear path of travel for maintenance vehicles. Trail furniture and other features that attract concentrated use shall be located away from maintenance roads and if proposed at maintenance access points shall be sited so as to accommodate maintenance needs.

Levees and flood walls. In addition to the above, required access standards for trails on levees include:

- a. Army Corps of Engineers (ACOE) levee standards and FEMA National Flood Insurance Program (NFIP) standards must be met for any construction on levees. Additional ACOE requirements or restriction may apply if the levee was constructed by the ACOE and subject to Section 408 approval. No plantings are allowed on levees aside from herbaceous plantings that can be mowed and maintained to allow visual inspection of the levee. No irrigation, even temporary, shall be allowed on levees.
- b. No fencing shall be allowed on levees aside from at trail entrances or at channel crossings. Proposed access ramps should not result in a decrease to the levee section.

Reservoirs and Percolation Ponds. In addition to the above, required access standards for trails along reservoirs and percolation ponds include: Trails along Water Utility facilities, such as reservoirs, dams and percolation ponds, must be located in a manner which does not impede the function of or access to the facility or any appurtenances or impair maintenance of the facility. In the case of reservoirs, Division of Safety of Dams (DSOD) and/or State Water Resources Control Board (SWRCB) requirements may apply if the Trail Project may impact the dam or function of the dam or water quality of source of supply reservoirs.

4.8 Regulatory Compliance

California Environmental Quality Act (CEQA)

Partner Agencies will conduct environmental review pursuant to CEQA for the proposed Trail Project and in nearly all cases will act as the CEQA Lead Agency. The appropriate CEQA document or exemption category must be identified in the Trail Screening Application. Valley Water will act as Responsible Agency and as such anticipates consultation during the scoping, administrative draft, and public review draft stages of development of the CEQA document. The purpose of the consultation is to ensure that the CEQA document that will be used later for Valley Water's CEQA compliance

addresses its interests. Valley Water will review and provide written comment on draft CEQA documents. The Trail Project CEQA document must be approved by the Partner Agency before the Valley Water Board of Directors considers final approval of a JUA.

Regulatory Permitting

The Partner Agency is responsible for securing permits from all regulatory agencies prior to final approval of Valley Water's Water Resources Protection Ordinance Encroachment Permit for the Trail Project. The Partner Agency should consider long-term maintenance and adaptive management plans when seeking regulatory permits.

27



ATTACHMENT 1. TRAIL PROJECT SCREENING REQUIREMENTS

- 1. Vicinity map showing the location of the Trail Project relative to existing roads and trails
- 2. Conceptual site plan including the following information:
 - o General contours
 - Boundaries of Valley Water lands and adjacent parcels, including all Valley Water and non-Valley Water easements and FEMA flood zones
 - Top of bank, centerline of the watercourse and dripline of the riparian canopy
 - Proposed trail alignment, engineered structures (bridges, underpasses and ramps, overcrossings, etc.), trailheads, or other major improvements
- 3. Project Description. Provide a short description of the trail and engineered structures indicating width, shoulders, surfacing material and any other design objectives. Indicate whether the Trail Project is within an approved plan, and any project-specific planning or public outreach conducted and/or planned.
- 4. Valley Water Operations and Access. Describe how the project will maintain necessary access for Valley Water operations and maintenance activities. For Trail Projects located within or adjacent to a capital project planned by Valley Water, describe how the Trail Project proposes to integrate with, or avoid impacts to, the Valley Water capital project.
- Water Quality and Habitat Protection. Describe grading and drainage improvements proposed to address stormwater flows from the trail surface. Indicate potential impacts to riparian or wetland habitat, mature native trees, or other sensitive or protected biological resources.
- 6. Trail Operations and Maintenance. Outline long-term maintenance and security considerations and describe the capacity of the jurisdiction to maintain, patrol, and manage the Trail Project in perpetuity. Include information about existing, similar maintenance programs and demonstrate the expertise and ability to address expected and unforeseen future maintenance and security issues. Describe any public safety or security measures included in the project.
- 7. Environmental Review and Permitting. Identify the anticipated level of CEQA environmental review and regulatory permits for the Trail Project.
- 8. Proposed Schedule.



ATTACHMENT 2. JOINT USE AGREEMENT APPLICATION REQUIREMENTS

1.	Cor	ncept design drawings and site plan including:
		A vicinity map showing the location of the Trail Project relative to existing
		roads and trails
		Accurate contour lines showing topography at reasonable intervals on slopes
		greater than five percent
		Boundaries of Valley Water and adjacent parcels, including all Valley Water and non-Valley Water easements
		Top of bank and centerline of watercourses
		·
	Ш	Vegetation types, resource agency jurisdictional areas and boundaries (from
		Biological Resources Assessment)
		Location, common name, diameter and number of trees to be removed or
		located near improvements, measured 4.5 feet above grade.
		FEMA flood zones, water surface elevations, and flow rates
		Proposed trail alignment and locations of bridges, trailheads, drainage
		features, or other major improvements
		Location of all existing improvements and utilities
		Existing drainage patterns and drainage patterns as a result of the Trail
	_	Project
	П	Typical trail cross sections including surfacing materials
		,,
	Ц	Conceptual pedestrian detour plans that can be utilized during trail closures
_		Los Parkardado Mala Taril Dorina (academa (Crista academa (Cri

- 2. Hydraulic Analysis. If the Trail Project or a portion of it is proposed within a creek channel or its active floodplain attach hydraulic analysis showing no adverse impact to the channel's ability to convey flows. This requirement may be waived in upper reaches or small creeks.
- 3. Biological Resources Assessment that addresses any impacts to special status species, sensitive or jurisdictional habitats, mature native trees, and wildlife corridors (See Attachment 3 Biological Resources Assessment Requirements).
- 4. Trail maintenance plan and commitment of financial resources to implement the plan.
- 5. Detailed schedule including public planning process, environmental review, and consideration for approval by the Partner Agency governing body.

ATTACHMENT 3. BIOLOGICAL RESOURCES ASSESSMENT REQUIREMENTS

Table of Contents

- 1. Project Description
- 2. Environmental Setting
- 3. Methodology and Biologist Qualifications
- 4. Vegetation and Wildlife Habitat in the Project Area
- 5. Wildlife Corridor Assessment
- 6. Jurisdictional and Valley Habitat Plan Fee Zones in the Project Area
- 7. Special Status Species Potentially Occurring in the Project Area
- 8. Potential Project Impacts
- 9. Feasible Alternatives to Avoid Impacts
- 10. Impact Avoidance and Minimization Measures
- 11. Compensatory Mitigation Requirements and Recommendations

Figures

- Figure 1: Trees >3" DBH and above proposed for removal.
- Figure 2: Aerial image of biological assessment area and surrounding land uses.
- Figure 3: Aerial image of vegetative communities and developed areas within the Project area.
- Figure 4: Riparian habitat within the Project area.
- Figure 5: CNDDB occurrences within a 1-mile and 2-mile radius of the Project area.
- Figure 6: Santa Clara Valley Habitat Plan fee zones, if applicable.

Tables

- Table 1. Sensitive and Jurisdictional Areas Located in the Project Area
- Table 2. Trees >3" DBH Proposed for Removal
- Table 3. Special Status Species with Potential to Occur in the Project Area
- Table 4: Avoidance and Minimization Measures

Appendix A Board Resolutions



31

RESOLUTION NO. 72-44

STATING POLICY OF
SANTA CLARA COUNTY FLOOD CONTROL AND WATER DISTRICT
REGARDING RECREATION USES OF GROUNDWATER
RECHARGE FACILITIES

WHEREAS, groundwater recharge facilities, consisting of spreading basins or percolation ponds, have and will be constructed, operated and maintained by this District in order to supplement the natural recharge of the underground water basins of Santa Clara County; and

WHEREAS, such facilities provide an opportunity for wateroriented, public recreation; and

WHEREAS, a public recreation use of groundwater recharge facilities can only be compatible with the recharge function under certain restrictions upon such recreation use all as more fully set forth in "Statement Regarding Recreation Use of Groundwater Recharge Facilities" of June 1972 to which reference is hereby made; now, therefore, be it

RESOLVED, by the Board of Directors of Santa Clara County
Flood Control and Water District that the following statement of
policy regarding recreation use of this District's groundwater
recharge facilities shall be and the same is hereby adopted:

1. Compatible public recreational use of the lands adjacent to, and of the water surface of, groundwater recharge facilities is favored.

- 2. Said facilities shall be so operated and maintained as to permit such joint use wherever feasible.
- 3. The provision of recreational structures, facilities and amenities and their maintenance for safety and sightliness, together with the control of the recreation use, shall be wherever possible the responsibility of an appropriate public agency by contract with this District.
- 4. The following recreational activities are incompatible with the water conservation objective of the facilities and will be prohibited:
 - a. Swimming and wading.
 - b. Motorboating.
 - c. The operation of motor vehicles or the presence of large animals within, on or immediately adjacent to the side slopes of a recharge basin.
- 5. District water supply revenues will not be used to meet the cost of such recreation uses as on-shore facilities, fish stocking and replacement, public liability insurance, policing and supervision.

PASSED AND ADOPTED by the Board of Directors of Santa Clara
County Flood Control and Water District this 13th day of June 1972,

Resolution No. 72-44, STATING POLICY OF SANTA CLARA COUNTY FLOOD CONTROL AND WATER DISTRICT REGARDING RECREATION USES OF GROUND-WATER RECHARGE FACILITIES, by the following vote:

AYES:

Directors

.. 04

J. CHIRI, V. F. CORSIGLIA, M. E. DULLEA,

J. J. LENIHAN, R. T. SAPP, R. J. STURLA,

NOES:

Directors

F. A. WILCOX

ABSENT:

Directors

MONE

NONE

SANTA CLARA COUNTY FLOOD CONTROL AND WATER DISTRICT

ATTEST: VIOLET V. ENANDER

Clerk of said Board of Directors

STATEMENT REGARDING RECREATION USE OF GROUNDWATER RECHARGE FACILITIES

June 1972

The Santa Clara County Flood Control and Water District has been asked to discuss the cost or policy matters relating to the use of groundwater recharge ponds for recreation. It is clear from our studies and those of others that some aspects of recreation and groundwater recharge conflict with each other. However, this does not mean that groundwater recharge ponds cannot be used for recreation. Groundwater recharge ponds can be used for recreation provided that appropriate coordinated efforts are made by the respective jurisdictions handling groundwater recharge and recreation, and further, that appropriate cost allocations are made between these two purposes.

For example, the recreation activity must accept full responsibility for the handling of people who would use the groundwater recharge facility, such as accepting liability responsibility, taking care of policing, and providing parking facilities. As in all recreation areas, there is the problem of trash and litter which requires continual attention. The use of groundwater recharge facilities for recreation provides greater opportunities for vandalism of the control works necessary to the basic function of groundwater recharge. Some recreation users plug outlets, change controls, block overflow weirs, and break valves and other

control mechanisms. The cost of preventing this type of vandalism together with the repair of such damages can be appropriately shared by the recharge and recreation agencies.

Wading or swimming in groundwater recharge ponds is not acceptable and must be prohibited. These types of activities break down the agglomerated particles and stir up the fine soil materials which settle to create a thin film of relatively impermeable material over the sides and bottoms of the ponds. This prevents infiltration of water and therefore reduces, by a considerable amount, the groundwater recharge capability. In addition, there is a public health problem which arises from the fact that the recharge water is not chlorinated and a concentrated use of the facility by swimmers creates an unsanitary condition which is not acceptable to the Public Health regulatory agencies.

The passive recreation uses such as aesthetic enjoyment, fishing, perhaps some forms of model boating or even sailing and rafting (which may not be exactly passive in themselves) can be considered compatible to some extent with groundwater recharge under appropriate regulations. It is clear that any recreation activity in and around the percolation ponds provides an opportunity for the disposal of trash and litter into the water system. This trash and litter has a tendency to seal off the sides and bottom of the ponds, reducing the total amount of groundwater recharge. In order to maintain the groundwater recharge capability

the ponds would have to be cleaned more often at an increased cost.

It may, in some locations, be possible to increase the number of percolation ponds so that the reduction in groundwater recharge caused by recreation activities is made up by the increased number of recharge facilities. However, it is clear that the cost of the increased number of recharge facilities required to make up the lost groundwater recharge capability should be assigned to the recreation users.

There are also operational problems which must be faced in a cooperative fashion by the recreation and water agencies. example, it appears that a wet and dry cycling operation with the dry periods relatively frequent increases the total quantity of water recharged. It also reduces insect problems and algae and weed growth. It is also obvious that such a wet-dry operation would adversely affect any fish population and would cause complaints by the recreation users who desire to see the basins full of water at all times. It may be possible to operate the groundwater recharge facilities in a relatively continuous fashion; that is, keep them full until the groundwater recharge rates are reduced to the point of diminishing returns and then the ponds could be dried and cleaned in order to reestablish the recharge rates. Under this form of operation cleaning would normally be done about once or twice a year. During these cleaning operations the fish would have to be transferred into holding ponds in order

to maintain a fish population or the area restocked after cleaning.

This can be done, but the cost of such handling and restocking

are appropriately charged to the recreation users.

It is clear that a combined recreation-groundwater recharge facility would result in a less flexible operation from a water supply standpoint. The recreation user would be in large numbers and when recreation was adversely affected by some water supply operation you could expect considerable complaints. However, little or nothing is heard in the way of complaints over the lack of groundwater recharge. Recharge apparently is something that few people fully appreciate.

To make groundwater recharge facilities more acceptable for recreational use, it would be desirable if there were areas adjacent to the water suitable for parking, picnicking, and other recreation activities. Naturally, from a groundwater recharge standpoint, a minimum amount of adjacent land area is acceptable for operation and maintenance and, therefore, the area obtained for groundwater recharge is primarily the water surface. This adjacent land needed for recreational services can be obtained by the recreation agency either at the time of purchase of the recharge area or later if the area is undeveloped. In some cases it may be possible to add recharge facilities to existing park and recreation areas using some of the area already available if it is desirable to add a water body to the park.

From a groundwater recharge standpoint, a number of small ponds provide a greater ease and flexibility of operation as well as allowing them to fit in with the terrain. Therefore, small areas are more suitable for groundwater recharge, while larger water areas are more desirable from a recreation standpoint. It is also desirable to have groundwater recharge facilities that are easy to maintain and in the smaller facilities the rectangular units are preferable. However, the recreation users desire, from an aesthetic standpoint, curved ponds with projections and convolutions to improve the appearance of the water-land area. These types of aesthetic treatments are more adaptable to larger size ponds, considering maintenance problems, but the larger ponds have less flexibility of operation.

The deeper the groundwater recharge ponds are, the better they are for groundwater recharge; this parameter would appear to agree with the recreation uses of boating and fishing. The ponds should be shallower for wading or swimming but since these uses should be prohibited for other reasons then the depth of pond does not seem to be important from a recreation standpoint. However, deeper ponds do present a problem from a public safety standpoint.

The steeper the side slope of the recharge ponds the better it is for groundwater recharge while the flatter side slopes are more desirable from a public safety standpoint. If recharge facilities are to be used for recreation, then it would appear

desirable to add a benched trailway at or immediately above the water surface in the pond. This would provide a means for people who fall into the water to climb out of the ponds where otherwise they may not be able to climb the steep side slopes. This bench or trail adjacent to the water surface would also provide a safe means to meet the desire of people to get closer to the water. The cost of constructing a benched trailway on the side slopes of recharge ponds appears to be a recreation user cost.

It may be concluded, then, that in spite of the fact that recreation and groundwater recharge have some major areas of incompatibility, appropriate cooperation and allocations of cost between water and recreation agencies would permit groundwater recharge facilities to be used for recreation. This dual use requires a full recognition of the problems and appropriate cooperation between the responsible agencies. The recreation agencies should provide appropriate insurance protection, the necessary onshore facilities, fish stocking and replacement, and policing or supervision of the recreation activities at the groundwater recharge facilities. Swimming and wading would have to be prohibited, the use of motor boats on the water would be prohibited and the use of motor vehicles and horses, which cause erosion of the side slopes of the pond areas, would also be prohibited. water agency would have to develop an appropriate operations program to provide maximization of the groundwater recharge while

at the same time considering the recreation needs, develop vandal proof operation devices and fence critical areas, and take appropriate measures to control insects and aquatic weeds as well as generally maintaining the groundwater recharge facility.

Lloyd C. Fowler
Director of Engineering
Santa Clara County Flood Control
and Water District
June 1972

RESOLUTION NO. 74-38

JOINT PUBLIC USE OF DISTRICT FACILITIES

Water District that, it being deemed in the public interest to secure diversified uses of District property to the greatest extent compatible with the primary purpose of such property, it is hereby declared to be the policy of this Board that, upon conditions outlined below and others of like nature deemed necessary by this Board, the joint use of District facilities by properly empowered public agencies is favored.

- A. Such joint use shall not unduly interfere with the District's use;
- B. The agency which it is proposed shall make such joint use will assume full responsibility for maintenance and policing of the use and full responsibility for damage or claim of damage of every kind resulting from the use and will further provide adequate public liability insurance coverage;
- C. The installation, maintenance and removal of improvements or structures necessary or convenient to the joint use shall be at the sole cost of the agency proposing such joint use; and
 - D. The agency proposing such joint use will secure the

Resolution Declaring Policy Governing Joint Public Use of District Facilities.

comment and opinion of the adjacent property owners and of the affected community by public hearing and make a report of such comment as part of its proposal; provided, that the requirement of a public hearing may in any appropriate case be waived by the District.

AYES: Directors J. CHIRI, M. E. DULLEA, P. T. FERRARO,

J. J. LENTHAM, E. A. MIRAGEOU, C. RUSH, R. T. SAPP.

NOES: Directors None

ABSENT: Directors J.J. Lenihan, E.A. Mirassou

SANTA CLARA VALLEY WATER DISTRICT

By: See Chairman of the Board of Director:

ATTEST: VIOLET V. ENANDER

Clerk of said Board of Directors

RESOLUTION NO. 82-30

DECLARING POLICY TO GOVERN JOINT USE OF LANDS ACQUIRED FOR UPPER AND LOWER LLAGAS CREEK PL 566 WATERSHED PROJECTS

RESOLVED, by the Board of Directors of Santa Clara Valley Water District, that it shall be the policy of this District that it shall neither make nor permit any use whatever for public access for park, trail, recreation or similar purposes of lands presently owned or acquired by it for the Upper and Lower Llagas Creek PL 566 Watershed projects while adjacent lands are within the areas designated as "Resource Conservation Areas" in the land use plan of the General Plan of the County of Santa Clara.

PASSED AND ADOPTED by the Board of Directors of Santa Clara Valley Water District on May 25, 1982, by the following vote:

AYES:

Directors

M. E. DULLEA, P. T. FERRARO, A. H. FISHER, R. W. GROSS.

L. J. LENHAN, A. T. PFEIFFER, S. SANCHEZ

NOES:

Directors

None

ABSENT: Directors

None

ABSTAINED: Director

James J. Lenihan

SANTA CLARA VALLEY WATER DISTRICT

Directors

Chairman of the Board

ATTEST: SUSAN A. EKSTRAND

Clerk of the Board of Directors



Santa Clara Valley Water District CONFORMED COPY

File No.: 18-0645 **Agenda Date:** 8/14/2018

Item No.: 4.2.

BOARD AGENDA MEMORANDUM

SUBJECT:

Santa Clara Valley Water District Partnership Agreements with County of Santa Clara.

RECOMMENDATION:

- A. Adopt a JOINT RESOLUTION OF THE BOARD OF SUPERVISORS OF THE COUNTY OF SANTA CLARA AND THE BOARD OF DIRECTORS OF THE SANTA CLARA VALLEY WATER DISTRICT APPROVING SHARED PRINCIPLES AS A FRAMEWORK FOR THE LAND USE RELATIONSHIP BETWEEN THE PARTIES;
- B. Approve a Memorandum of Agreement Regarding the Land Use Relationship with Santa Clara Valley Water District for a five-year term that may be extended for successive five-year terms with written approval by both parties;
- C. Approve and authorize the Chief Executive Officer (CEO) to execute the Master License Agreement By and Between the Santa Clara Valley Water District and the County of Santa Clara for Mutual Access to County of Santa Clara Parkland and Santa Clara Valley Water District for a five-year period with three renewal terms of five years subject to the written approval of both parties; and
- D. Approve the Master Partnership Agreement for Recreational Use of Certain District Lands, Reservoirs, and Recharge Ponds with the County of Santa Clara.

SUMMARY:

For over 60 years, the Santa Clara Valley Water District (District) and the County of Santa Clara (County) have worked together to effectively manage an integrated system of land and water that serves multiple purposes. By working together, we have protected water quality, provided for recreational use of the reservoirs and creeks, provided education on water conservation, enhanced natural resources, restored habitats, improved flood protection, and removed mercury from the environment.

Under an existing agreement with the District, County has the authority to make available for public recreation ten reservoirs and five ponds owned and operated by the District. Approximately 6,000 acres of District property is leased to the County for recreational purposes; half of the County's 28 parks incorporate or abut District property.

File No.: 18-0645 **Agenda Date:** 8/14/2018

Item No.: 4.2.

The County spends an estimated \$3 million each year managing public use of District reservoirs and riparian corridors. Through this partnership, the agencies support public launch of approximately 23,000 boats annually. The County conservatively estimates that approximately 66,000 visitors participate in boating and approximately 138,000 visitors participate in fishing each year. In addition, approximately 5,000 people camp at the Coyote Lake Campground constructed and operated by the County on District property. The combined total of these activities accounts for roughly 7% of the total County visitation. In addition to reservoir use, the multi-jurisdictional regional trails system that follows creek corridors partially controlled by the District supports millions of recreational visits annually. The public values the seamless access and recreational use of the combined system of County and District lands, reservoirs, creeks, and visitor-serving facilities.

Our two organizations successfully collaborate on numerous projects, including, but not limited to, the Vessel Inspection Program, remediation of mercury at Almaden Quicksilver County Park, flood protection, creek clean-up events, the Habitat Conservation Plan, and developing an inter-connected system of trails in cooperation with numerous other agencies.

The partnership is formalized through a Master Reservoir Lease, by which the District allows public recreation under the management of the County; and a Master License agreement by which the County permits District access and limited use of Park property.

The existing Master Reservoir Lease was approved by the District Board and the Santa Clara County Board of Supervisors (Board of Supervisors) on September 10, 1996, for a 20-year term through 2016. The lease was amended in 2005 to update the mapped areas and amended a second time in 2009 to incorporate a small parcel next to Vasona Reservoir into the existing agreement. A two-year extension of the current lease was jointly approved in August 2016.

On May 17, 2017, the District Board and the Board of Supervisors agreed to appoint ad-hoc subcommittees to jointly meet to resolve any outstanding and unresolved issues relative to the renewal of the agreements. The two ad-hoc subcommittees did not meet and in late 2017 both the District and the County ad-hoc subcommittee members asked for both agencies' staff to continue to work toward resolution. At the CEO's direction, in February 2018, the Chiefs from the Water Utility, Watersheds and External Affairs took over negotiations on behalf of the District.

In July of 2018, both District and County staff reached consensus on all areas of the proposed agreements.

Overview of Proposed Agreements

District and County Parks staff have come to agreement on the following documents:

A Joint Resolution (Attachment 1) of shared principles that is intended to frame the District-County land use relationship for existing and future agreements and interactions relating to County parkland and District properties. These Shared Principles shall be re-evaluated every five years so that the District and County may determine whether to update or revise the Shared Principles which shall only be done by approval of both the County's Board of Supervisors and

File No.: 18-0645 **Agenda Date:** 8/14/2018

Item No.: 4.2.

the District's Board of Directors.

A Memorandum of Agreement (Attachment 2) that is to set forth the terms and conditions, scope of work and responsibilities of the County and District associated with their collaboration in seeking mutually agreed upon opportunities to implement the Shared Principles.

- A Master License Agreement (Attachment 3) which provides a process for expedited review and approval of District and County Parks requests for temporary access permits on District/County Parks properties
- A Master Partnership Agreement (Attachment 4), which will replace the Master Reservoir Lease and provide a new framework for how the District and County Parks collaborate on recreational uses of District property.

Notable Changes In New Agreements

The Master Partnership Agreement succeeds and replaces the Master Reservoir Lease. The Master Partnership Agreement provides a renewed commitment to partnership in the operation of District properties for public recreational use and makes the following key changes from the earlier Master Reservoir Lease:

- Incorporation of the new Shared Principles being considered by the Board today (Recitals; Appendix C);
- More detailed provisions regarding the District's ability to modify or suspend permitted recreational uses (par. 2(c)-(d));
- Upon termination of expiration of the agreement, the County shall not be required to remove County improvements from District property (Par. 2(f));
- Specified limitations regarding fish stocking (par. 4(e));
- The District is now responsible for repairing and replacing County Improvements damaged or removed by the District (e.g., as a result of District construction projects) (par. 4(h); (5(g));
- Specification that County has no obligation to undertake actions to address conditions resulting from low water levels (par. 4(o));
- Requirement that the District provide the County with annual notice of the scheduled operational levels for each reservoir on District Property for the remainder of the calendar year (par. 5(d));
- Requirement that the District engage the County early in conceptual and subsequent planning and design for projects (par. 5(e), 5(h));
- Working Groups and Process for Developing Written Protocols. To address issues that are current challenges for District and County Parks staff (e.g. water quality, fish stocking, fishing events) as well as for future issues that may arise, a process for working groups to establish written protocols is outlined so that these issues may be consistently addressed (par. 6);
- Requirement that the County comply with the District's mussel prevention program and the

File No.: 18-0645 **Agenda Date:** 8/14/2018

Item No.: 4.2.

Bay Area Consortium for zebra and quagga mussels coordinated prevention plan where boating and fish stocking are allowed (par. 7(c)(3));

- Specification that the parties will share the cost of repairs, maintenance, or improvements where they agree that items significantly relate to both the County's Permitted Recreational Uses and the District's uses of the Premises (par 8(b)(1));
- Specification that "where mutually agreed upon in writing by the Parties", the District may fund repairs, maintenance, or improvements to District Property for recreational uses (par. 8(b)(2));
- Specification that for Permitted Recreational Uses, the parties will look for opportunities to partner on projects of mutual interest (par. 11(a)); and
- Modification of the indemnification provisions to shift additional risk to the District.

FINANCIAL IMPACT.

There is no financial impact associated with the consideration of this item, however significant costs could be incurred by the District depending on the County of Santa Clara exercising certain terms within the agreement, the volume and nature of future claims or suits for damages by third-parties, and the scope of future District projects creating a need to repair or replace County improvements on District property.

CEQA:

Approval of the Joint Resolution, Memorandum of Agreement, and Master License Agreement is not subject to CEQA review pursuant to Section 15061(b)(3) of the CEQA Guidelines which states that "CEQA applies only to projects which have the potential for causing a significant effect on the environment."

A negative declaration (ND) was adopted by the District on September 10, 1996 before the 1996 Master Reservoir Lease was approved. Staff has determined that execution and implementation of the Master Partnership Agreement would not result in any new significant impact or a substantial increase in severity of a previously identified significant impact as disclosed in the ND. Thus, no further environmental review would be required and the District may rely on the adopted ND to approve the Master Partnership Agreement.

ATTACHMENTS:

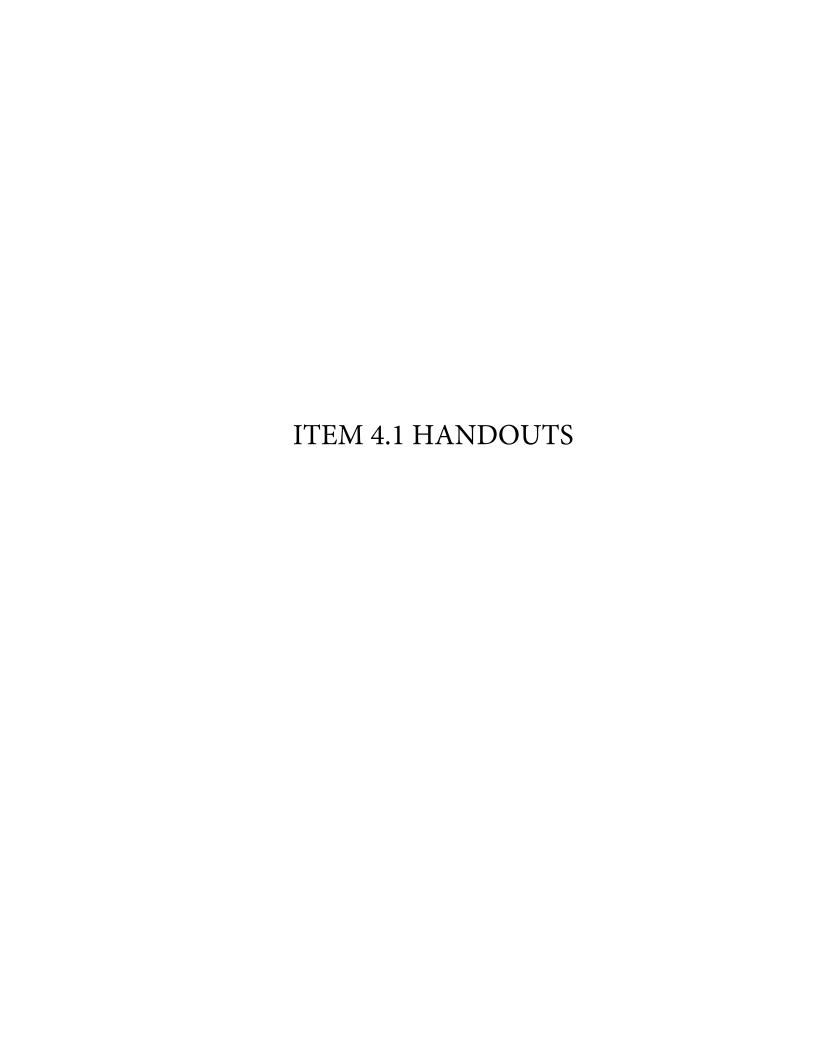
Attachment 1: Joint Resolution

Attachment 2: Memorandum of Agreement Attachment 3: Master License Agreement Attachment 4: Master Partnership Agreement

UNCLASSIFIED MANAGER:

Rick Callender, 408-630-2017

Appendices available at: https://scvwd.legistar.com



Michele King

Subject: FW: comment BPPC Jan 25 Item 4.1. Trails Policy Criteria and Guidance

From: D. Muirhead <doug.muirhead@stanfordalumni.org>

Sent: Sunday, January 24, 2021 11:08 AM

To: Clerk of the Board <clerkoftheboard@valleywater.org>

Subject: comment BPPC Jan 25 Item 4.1. Trails Policy Criteria and Guidance

Dear Board Policy and Planning Committee members and staff, Meeting Monday, January 25, 2021 2:00 PM

Zoom Meeting ID: 970 6472 5908

Agenda Item 4.1. Trails Policy Criteria and Guidance

Two process complaints and one question on guidance policy.

Complaint 1:

The Trails document last page says

Appendices available at: https://scvwd.legistar.com
The printed link just gives a list of Board meetings.

The actual link

https://scvwd.legistar.com/View.ashx?M=A

gives

This record no longer exists. It might have been deleted.

Complaint 2:

I do not know how the December "community meeting" was advertised. It did not appear in the monthly newsletter and this project has dragged on for such a long time that I no longer remember if there had ever been an interest list. For this BPPC discussion, it would have been useful to at least have had a meeting summary as well as the attendee comments and staff response.

Question:

Multiple jurisdictions and agencies have master trail plans. Of particular note are those from County Parks and VTA. We are interested in "commuter highways" for bicycles and pedestrians. How do the Trails Policy Criteria and Guidance encourage or discourage the master plans for cross-county trails to support transportation mode shift? Some specific issues are lighting and hours of operation.


Thank you for your consideration, Doug Muirhead, Morgan Hill

- 3.0 Trails Policy Criteria
- 5. Habitat Protection.

Construction and use of Trail Projects must not result in serious or major disturbance to biological resources, including aquatic, riparian, and wetland habitat, and the streamside ecosystem.

6. Maintenance and Security.

Maintenance, policing, and management of the Trail Project is at the sole cost and responsibility of the Partner Agency.



Public Trails on Valley Water Lands – Policy Criteria and Guidance

Board Policy and Planning Committee January 25, 2021

Public Outreach Update

- Purpose and Need
- Goals of Policy Criteria and Guidance
- Goals of Public Outreach
- Public Outreach Process
- Draft Criteria and Guidance
- Next Steps





Purpose and Need

Valley Water Supports Trails and Access to Open Space

District Act

Resolution 72-44: Recreational Use

Resolution 74-38: Joint Use







Purpose and Need

What is compatible?



- Water storage
- Levees and floodwalls
- Flood flow capacity
- Aquifer recharge
- Mitigation



- Sediment Removal
- Levee and Bank Repair
- Vegetation management



- Water Quality
- Habitat Protection
- Restoration and Enhancement



Goals of the Policy Criteria and Guidance



- Provide clear standards to evaluate trails projects
- Clarify roles and responsibilities of Valley Water and Partner Agencies
- Define a collaborative process



Public Outreach Goals

Awareness - Education - Expertise - Input



Public Outreach Process


Fall • **Develop Policy Framework** 2018 and Outreach Plan, **Committee and Board Review** 2019 **Develop Trail Policy Criteria and Guidance** Summer/Fall 2020 **Outreach to Technical Experts, Public Agencies, Stakeholders** December 17 2020 **Community Meeting** Additional stakeholder 2021 input, Committee and **Valley Water** Spring/Summer **Board Review**

Policy Criteria Planning and Public Outreach

Partner Agency is responsible for conducting:

- Public Planning Process
- Community Outreach
- Stakeholder Engagement







Policy Criteria Flood Protection

Trail Projects must not:

- Reduce existing or design levels of flood protection
- Adversely affect existing FEMA flood mapping,
- Increase flooding or the frequency of flooding.









Policy Criteria Valley Water Operations

Trail Projects must not limit or constrain Valley Water access to maintain and operate its facilities.





Policy Criteria Valley Water Operations

- Sediment Removal
- Maintaining Native Plant Mitigation Sites
- Erosion Repair
- Vegetation Management
- Trails must be designed to withstand access by heavy equipment.









Policy Criteria Habitat Protection

Trail Construction and Use must not result in serious or major disturbance to biological resources, including aquatic, riparian and wetland habitats, and the streamside ecosystem.

- Sensitive Trail Siting and Design
- Maintain Native Tree Canopy
- Protective Design Features
- Enhancement of Existing Habitat









Trail Maintenance and Security

Maintenance, patrolling, and management of the trail is at the sole cost and responsibility of the Partner Agency. JUA Application requires:

- O & M Plan and a Commitment to Fund these costs for the life of the trail
- Partner Agency to remove a trail for Flood Control Improvements







Policy Criteria Channel Stability

Trail Projects, including any in-channel features, must not adversely affect channel bank or bed stability or cause or exacerbate existing erosion problems.

- Trail Ramps and Underpasses
- Pedestrian/Bicycle Bridges
- Restoration Structures







Policy Criteria Water Quality

Trail Projects must be designed to:

- Minimize erosion
- Reduce the flow of pollutants, including trash and litter, into the creeks





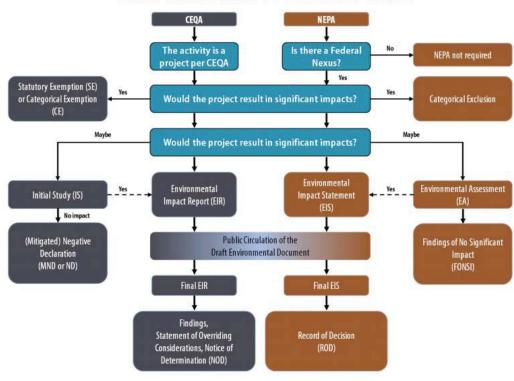


Regulatory Compliance

Partner Agency is responsible for:

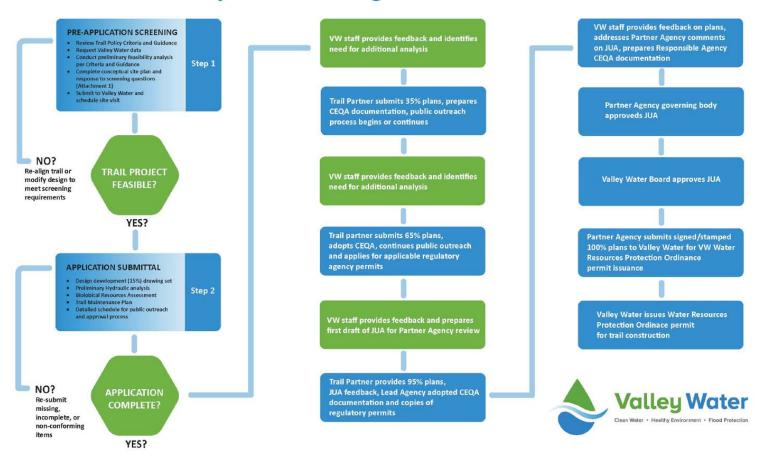
- Environmental review pursuant to the California Environmental Quality Act (CEQA)
- Obtaining all necessary regulatory permits

Environmental Process Flow Chart



Guidance to meet the Criteria

Trail Project Joint Use Agreement and Permit Process



Guidance to meet the Criteria – Habitat Protection

New construction of trails or trail segments within wetlands or parallel to waterways within contiguous riparian habitat shall be avoided, and an appropriate buffer provided where feasible.

Access areas to the waterway or riparian habitat for interpretive/educational purposes, aligned and designed to minimize impacts to habitat, are encouraged.

Trail Projects shall be located **along existing access roads or within other previously-disturbed areas**, and shall be generally limited to one side of the waterway.

Trail Projects shall avoid removal or substantial pruning of native trees, and seek an alignment that maintains a contiguous tree canopy

Habitat enhancement may be incorporated into the design of the Trail Projects to offset adverse effects and **create an overall beneficial impact** on habitat quality.

Trails Policy Criteria and Guidance: Next Steps

- 1. Board Committee input on criteria and guidance
- 2. Additional stakeholder input trails advocacy groups
- 3. Review by Board Advisory Committees
- 4. Board considers adoption of Criteria and Guidance





Valley Water

Clean Water • Healthy Environment • Flood Protection





CITY OF MORGAN HILL 17575 PEAK AVENUE MORGAN HILL, CA 95037 PHONE 408-779-7271

WWW.MORGANHILL.CA.GOV

January 25, 2020

Valley Water Attn: Clerk of the Board 5750 Almaden Expressway San Jose, CA 95188

Re: Draft Valley Water Trail Policy and Guidance

Dear Board Members and Valley Water Staff,

This letter is written comments on the Draft Valley Water Trail Use Policy and Guidance (Policy) listed as Item 4.1 on the January 25 Board Policy and Planning Committee meeting. As you and others at Valley Water are aware, the City of Morgan Hill has partnered with Valley Water for decades on numerous projects. The City has appreciated the commitment of Valley Water to our partnerships and appreciates the opportunity to comment on the Policy.

As the City currently holds multiple joint use agreements with Valley Water and several easements for use of Valley Water property, the City understands Valley Water's efforts to formalize this policy area. However, the City believes that Valley Water must do more than outline requirements of its partners in this Policy and must take an active leadership role in promoting and supporting the use of its lands to ensure social equity and inclusivity.

The Draft Policy increases the upfront costs and ongoing maintenance burden to the partner agencies. Per the Draft, Valley Water is committed to providing equal access to its lands regardless of racial or economic characteristics, however, the Policy delegates that role to the partner agencies to ensure this and takes no responsibility for ensuring this itself. It is understood and appreciated that Valley Water provides grant funding for the construction of projects, but cities, such as Morgan Hill, are in much greater need of maintenance dollars for these trails. City trails in or adjacent to urban areas provide Valley Water's greatest opportunity to support "use by all" but are also the most difficult to maintain and the highest used. By placing the burden completely on partner agencies, Valley Water is making it much more difficult for cities to implement and sustain these projects/trails. Additionally, Valley Water should consider the following:

- Maintenance by partner agencies often reduces Valley Water's maintenance responsibility as it relates to litter and trash - which often occur through unauthorized use of Valley Water lands.
- Joint Use Agreements allowing public use can reduce unauthorized and inappropriate use of lands and prevent graffiti and other damage to the facilities.
- Cities are often burdened with providing law enforcement support to Valley Water facilities which are attractive nuisances.

Before approving the Policy, Valley Water should identify funding and resources for the ongoing maintenance and management of these facilities to support social equity. Valley Water should further work to develop a



CITY OF MORGAN HILL 17575 PEAK AVENUE MORGAN HILL, CA 95037 PHONE 408-779-7271

WWW.MORGANHILL.CA.GOV

staffing plan to facilitate and support development of these facilities internally versus just regulating their use. By doing this Valley Water can lead in supporting access for all.

The City of Morgan Hill looks forward to future conversation in this area. Feel free to contact me at 408.782.9154 or chris.ghione@morganhill.ca.gov.

Sincerely,

Chris Ghione, Public Services Director

CC: Christina Turner, City Manager

Santa Clara Valley Water District



File No.: 21-0082 Agenda Date: 1/25/2021

Item No.: 4.2.

COMMITTEE AGENDA MEMORANDUM

Board Policy and Planning Committee

SUBJECT:

Work Plan, Meeting Schedule and Accomplishments Report.

RECOMMENDATION:

- Review 2021 Board Policy and Planning Committee's Work Plan and Accomplishments Report Α. and incorporate any new tasks; and
- B. Schedule Committee meetings as appropriate.

SUMMARY:

This item allows the Committee to review its 2021 Work Plan, meeting schedule and accomplishments report and identify additional tasks and schedule meetings as appropriate.

ATTACHMENTS:

Attachment 1: 2021 BPPC Work Plan & Accomplishments Report

UNCLASSIFIED MANAGER:

Michele King, 408-630-211

2021 Board Policy and Planning Committee Work Plan and Schedule 1/25/2021 2/22/2021 3/22/2021 4/26/2021 5/24/2021 6/28/2021 7/26/2021 8/23/2021 9/27/2021 10/25/2021 11/22/2021 12/27/2021 Subject Task 1/7/2021 A. Provide Support for Board Planning Activities Develop FY21-22 Board Policy Planning and Performance 1. Monitoring Calendars Planning for Board's FY22-23 Strategic Planning Workshop Discuss FY21-22 Board Budget Message & Board Work Plan Provide Support for Board Policy Review Report on Outreach Plan for use of District Property for Trails Χ Outreach Findings on the Untreated Surface Water Program Develop new Ends Policy reflecting the Board's Goals and Objectives for affordable and effective level and costs of services, and **Board Planning** associated strategies to achieve the goals and objectives for Flood 3. Protection Projects. (E-3) **Process** Review Ends Policy 4 (E-4) to properly document Board's vision and monitoring process on Flood Protection, Stream Stewardship, Trails, Χ 4. Open Space Preserve. Review Ends 2 (E-2) - There is a Reliable, Clean Water Supply for Χ Χ 5. Current and Future Generations. Revised Water Resources Protection Ordinance Χ Χ Climate Change Policy and Action Plan Χ One Water Countywide Framework Proposed Modifications to Board Governance Ends Policy General Principles E-1 and Glossary to Add Environmental Justice Language Χ C. Align Board Committees' Work Plans with Board Planning Calendar **Board Committees Principles and** Review Effectiveness of Board Advisory Committees (External) Other Assignments as Requested by the Board **Other Assignments** Requested by Board

2020 -2021 Board Policy and Planning Committee Accomplishments Report

Subject		Task	Action Taken
	A.	Provide ongoing support for Board Planning Activities	
	1.	Develop FY20-21 Board Policy Planning and Performance Monitoring Calendars	Draft FY21 Calendar approved by the Board on 8/11/20; Revsied and resubmitted to Board for approval on 10/27/20
	2.	Discuss FY20-21 Board Budget Message & Board Work Plan	FY21 Board Work Plan and Chair messaged approved by the Board on 8/11/20
	3.	Planning for Board's FY21-22 Strategic Planning Workshop	FT22 Strategic Planning Workshop recommendation approved by the Board on 11/24/20. Session scheduled for January 2021.
	B.	Provide Support for Board Policy Review	
	1.	Report on Outreach Plan for use of District Property for Trails	At the 10/26/20 meeting the BPPC recommended that staff schedule a public input meeting in mid-November or beginning of Deceber and return to the BPPC with a report on the public input.
	2.	Outreach Findings on the Untreated Surface Water Program	
		Develop new Ends Policy reflecting the Board's Goals and Objectives for affordable and	
		effective level and costs of services, and associated strategies to achieve the goals and	
	3.	objectives for Flood Protection Projects. (E-3)	
Board Planning Process	4.	Review Ends Policy 4 to properly document Board's vision and monitoring process on Flood Protection, Stream Stewardship, Trails, Open Space Preserve, and Climate Change policies.	BPPC continues to review and provide input on E-4 policy, including addressing protection of endangered species in Goal 4.1; clarifying that environmental stewardship is optimized in project planning and operations in Goal 4.2; incorporating environmental justice principles throughout the policy (including making E-1 a stand alone policy); removing the climate change goal and develop and stand-alone climate change Ends Policy and Climate Change Action Plan; as well as other minor wording changes.
	5.	Review Ends 2 (E-2) - There is a Reliable, Clean Water Supply for Current and Future Generations.	BPPC will review the restructuring of E-2 to include BAO Interpretations; connect with Water Supply Master Plan; reflect and incorporate strategies listed in all current master plans; incorporate language that reflects environmental and other beneficial, equitable, and affordable uses of water; and revise water supply to water resources to better reflect all water uses.
	6.	Revised Water Resources Protection Ordinance	
	7.	Climate Change Policy and Action Plan	BPPC reviewed the Climate Change Action Plan and Climate Change Ends Policy 5 (E-5) and suggested some additional clarification and language and authorized Board Chair to work with CEO to schedule policy discussion with the Board. Action Plan will return to the Committee for further review.
	8.	One Water Countywide Framework	

		Proposed Modifications to Board Governance Ends Policy General Principles E-1 and Glossary to Add Environmental Justice Language	BPPC has reviewed, provided input, and requested modifications to E-1 policy. At the 1/7/21 special meeting the BPPC approved presenting staff's proposed modifications to the full Board.
Board Committees	C.	Align Board Committees' Work Plans with Board Planning Calendar	
Principles and	1	Pavious Effectiveness of Reard Advisory Committees (External)	
Structures		Review Effectiveness of Board Advisory Committees (External)	
Board &	D.	Assignments as Requested by the Board	
Organization			
Performance			
Monitoring			