COYOTE CREEK FLOOD PROTECTION PROJECT

Preferred Project Alternative - Reach 8



Floodwall

Happy Hollow Park & Zoo

Kelley Park

Cooksy Stables

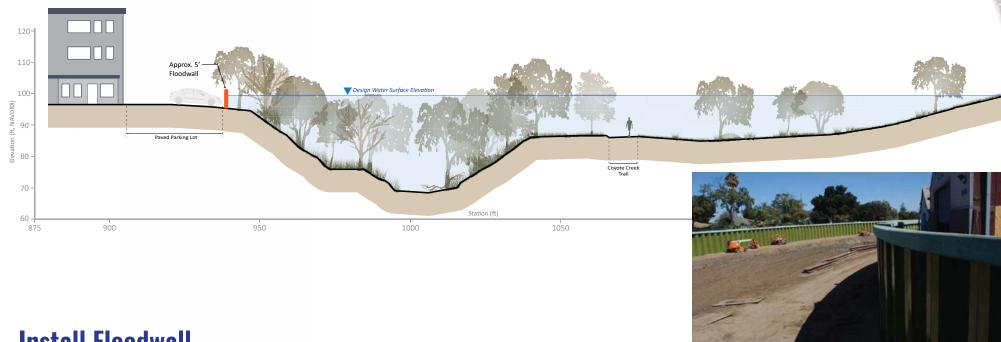
Berm

REACH 8

EXTEND LEVEE AND INSTALL FLOODWALLS TO PROTECT RESIDENTIAL, **BUSINESSES AND INDUSTRIAL AREAS**

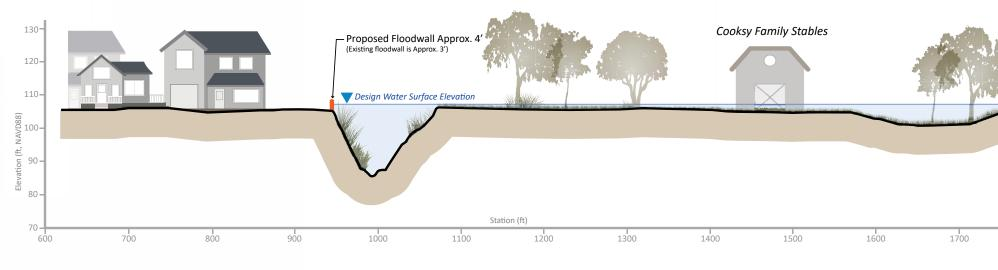
Areas upstream of Highway 280 with the highest risk of flooding include residential areas east of South 12th Street, the Rock Springs & Bevin Brook Drive communities as well as critical facilities such as the San Jose Water Company Groundwater Station. Below is a summary of the preferred alternatives aimed at reducing the risk of flooding for this area from a flood event similar to the 2017 event.

SOUTH 12TH ST. APARTMENT BUILDINGS



Install Floodwall

ROCK SPRINGS COMMUNITY/BEVIN BROOK DR












FLOOD RISK REDUCTION AT CRITICAL FACILITIES -TULLY RD GROUNDWATER STATION



Install Floodwall